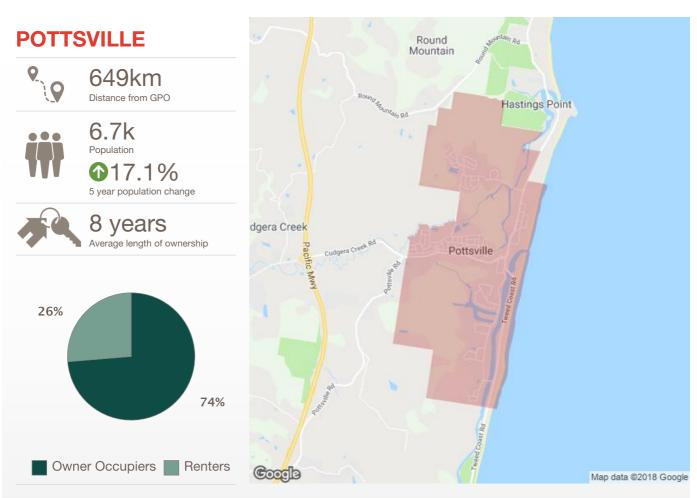




SELL + BUY + RENT

WWW.RAYREALESTATE.COM.AU PHONE: 02 6674 3444 INFO@RAYREALESTATE.COM.AU





The size of Pottsville is approximately 12.8 square kilometres. It has 5 parks covering nearly 0.6% of total area. The population of Pottsville in 2011 was 5,734 people. By 2016 the population was 6,713 showing a population growth of 17.1% in the area during that time. The predominant age group in Pottsville is 0-9 years. Households in Pottsville are primarily couples with children and are likely to be repaying \$1800 - \$2399 per month on mortgage repayments. In general, people in Pottsville work in a professional occupation. In 2011, 67.8% of the homes in Pottsville were owner-occupied compared with 70.6% in 2016. Currently the median sales price of houses in the area is \$720,000.

#	Ē	R	\bigcirc
Total dwellings	Total new listings*	Median Value	Total number currently listed
1,897	135	\$731,369	44
819	32	\$489,335	10

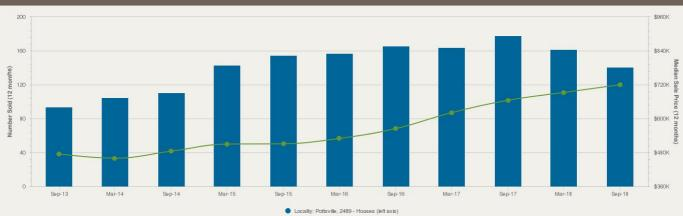
*Total number of unique properties listed for sale over the past 12 months.

17 December 2018



HOUSES: FOR SALE

Number Sold vs. Median Sale Price



Locality: Pottsville, 2489 - Houses (left axis)
Locality: Pottsville, 2489 - Houses (right axis)

Change in Median Price



Average Days on Market vs. Average Vendor Discount

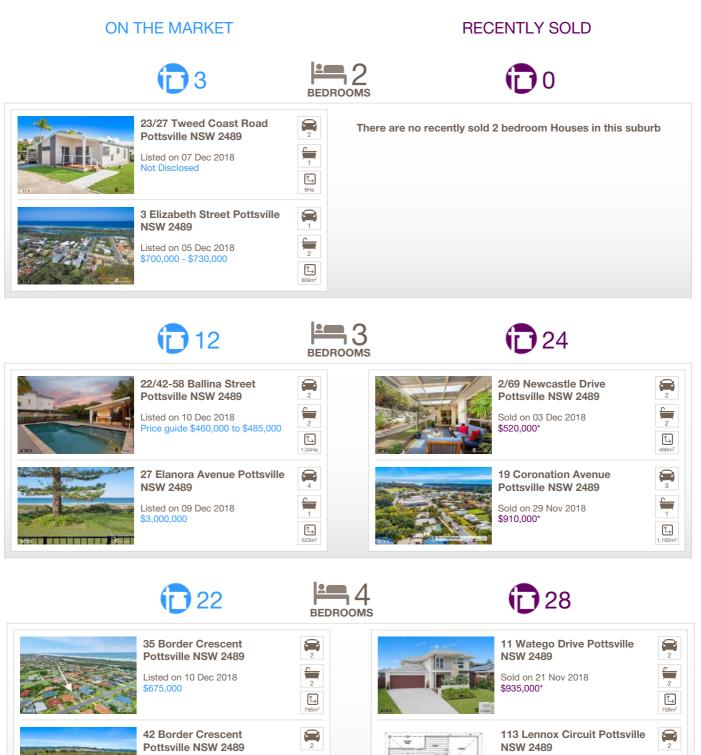


1	Upper Quartile Price*	\$807,500	The 75th percentile sale price of sales over the past 12 months within the suburb.	
\downarrow	Median Price*	\$720,000	The middle sale price of all transactions recorded over the past 12 months within the suburb. Note that sale prices lower than \$10,000 and higher than \$80,000,000 are excluded from the analysis.	
	S Lower Quartile Price*	\$650,000	The 25th percentile sale price of sales over the past 12 months within the suburb.	
	*Statistics are calculated over a rolling 12 month period			

17 December 2018







= number of houses currently On the Market or Sold within the last 6 months

Listed on 10 Dec 2018

\$900.000 - \$950.000

2

ĵ_)

*Agent advised

2

1

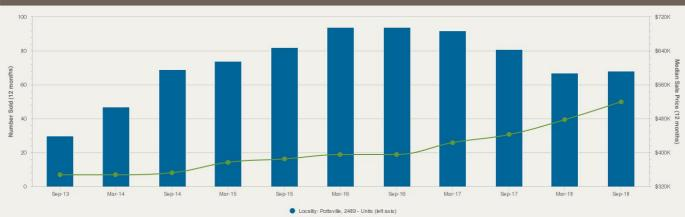
Sold on 12 Nov 2018

\$732,500*



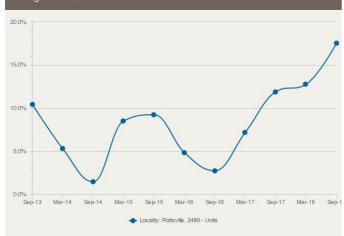
UNITS: FOR SALE

Number Sold vs. Median Sale Price

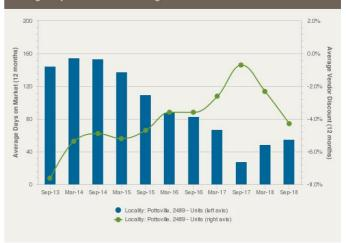


Locality: Pottsville, 2489 - Units (left axis)
Locality: Pottsville, 2489 - Units (right axis)

Change in Median Price



Average Days on Market vs. Average Vendor Discount

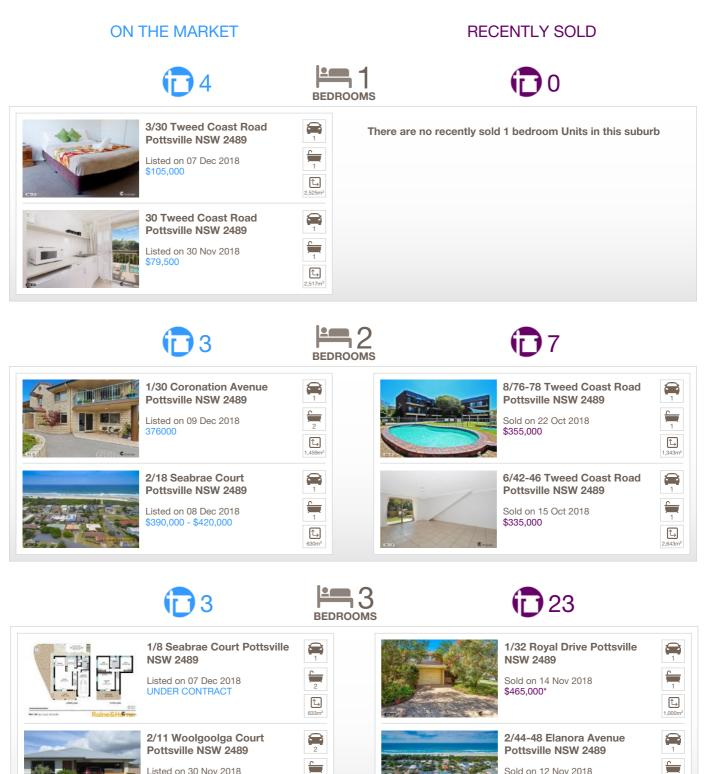


1	\$\$\$ Upper Quartile Price*	\$577,250	The 75th percentile sale price of sales over the past 12 months within the suburb.	
	\$\$ Median Price*	\$520,000	The middle sale price of all transactions recorded over the past 12 months within the suburb. Note that sale prices lower than \$10,000 and higher than \$80,000,000 are excluded from the analysis.	
	\$ Lower Quartile Price*	\$435,000	The 25th percentile sale price of sales over the past 12 months within the suburb.	
	*Statistics are calculated over a rolling 12 month period			

17 December 2018



UNITS: MARKET ACTIVITY SNAPSHOT



Sold on 12 Nov 2018 \$520,000

= number of units currently On the Market or Sold within the last 6 months

2

ĵ_)

Listed on 30 Nov 2018

\$650,000

*Agent advised

2

ĵ_)



HOUSES: FOR RENT



H2 **() ()** BEDBOOMS There are no 2 bedroom Houses for rent in this suburb **1**3 **3** BEDROOMS 2 **8 Coronation Avenue** 2/8 Arrawarra Street TE Pottsville NSW 2489 Pottsville NSW 2489 2 Listed on 06 Dec 2018 Listed on 04 Dec 2018 HILL \$500/W - /A ĵ_) î., **L** 4 **(11)** BEDROOMS 2 32 Newcastle Drive 2 28 Surfside Crescent Pottsville NSW 2489 Pottsville NSW 2489 3 2 Listed on 10 Dec 2018 Listed on 07 Dec 2018 \$590/W \$700/W ĵ_) î.,

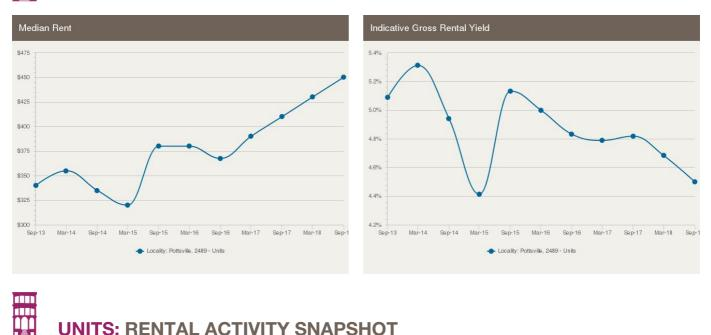
= number of houses observed as On the Market for Rent within the last month

17 December 2018

724m



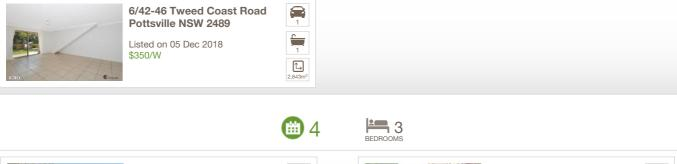
UNITS: FOR RENT



UNITS: RENTAL ACTIVITY SNAPSHOT



There are no 1 bedroom Units for rent in this suburb **())** 1 **H**2 BEDROOMS





= number of units observed as On the Market for Rent within the last month